

Analysis of the Italian Maritime Economy

Alessandro Panaro Head of Maritime Dept. SRM Intesa Sanpaolo Banking Group

Leghorn, 23rd May 2019



Maritime

Indicators

Ports &

Maritime

Finance

shipping

ABOUT MARITIME

newsletter

NEWS

Annual

Report

login/sign up

EVENTS

Mediterranean Observatory

CONTACTS

ew observatory: Α permanent analysis ports and shipping a

www.srm-maritimeconomy.com

SRM partner of the 2018 Dialogue of Continents Forum I Paris 3-5 September

SRM is partner of the 2018 Dialogue of Continents Forum. The event is organised by the Reinventing Bretton Woods

Geo-strategic scenarios of Italian ports in the Mediterranean | Assoporti | Rome, 19 July

On Thursday 19th July the Association of the Italian Ports presented a study on Geo-strategic scenarios of Italian ports in the Mediterranean Read More Italian Exellence: The Ro-Ro sector Article in "Porti campani in RETE" magazine

Italian Exellence: The Ro-Ro sector. This is the title of the analysis written by Alessandro Panaro. Head of "Maritime & Mediterranean Economy"

Read More

Network and Infrastructure | Confartigiato Conference | Bari, 13th July

On 13th July SRM will be speaker at one of the conference organized by Confartigianato in anticipation of the 2018 Mezzogiorno Convention

Read More

Italian Maritime Economy, China, energy corridors, ports and new routes: geomaps of a changing Mediterranean

Support our research project, register yourself and purchase the report



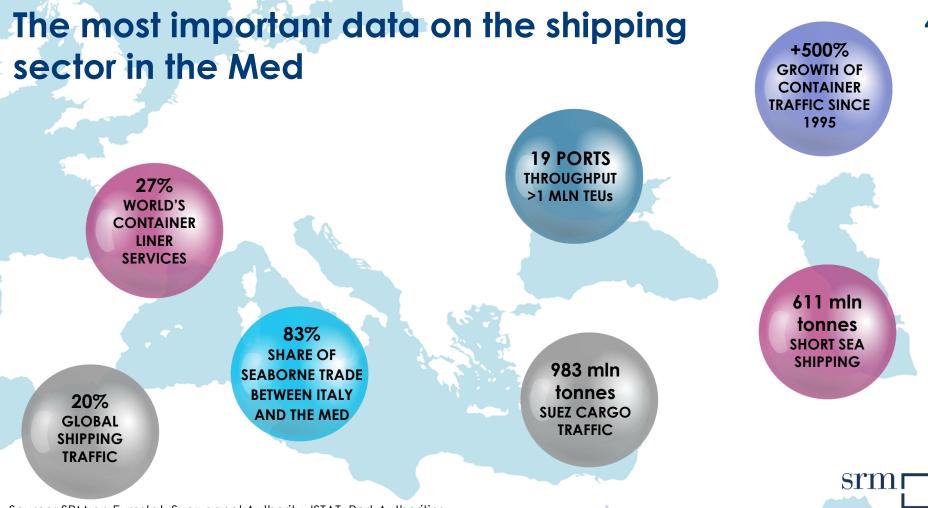
Read More

The growing role of Mediterranean

The Mediterranean Economic Scenario and competitiveness indicators

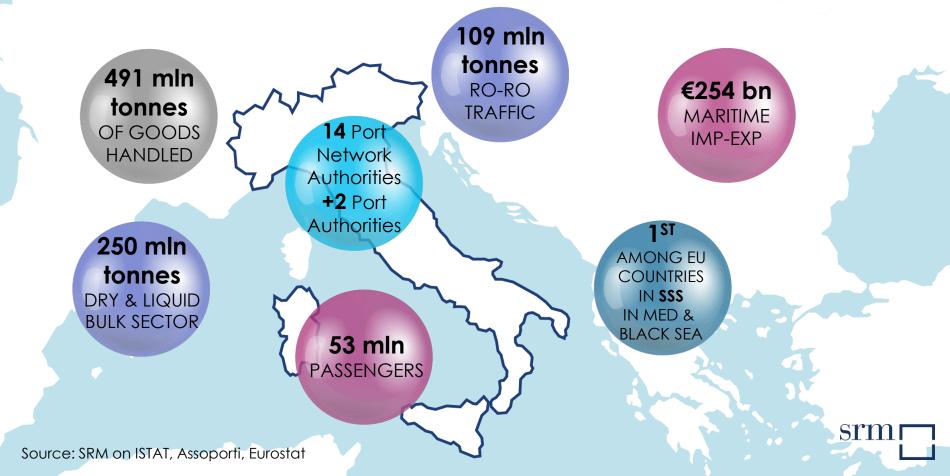
The **main phenomena** that will shape the future of the maritime sector



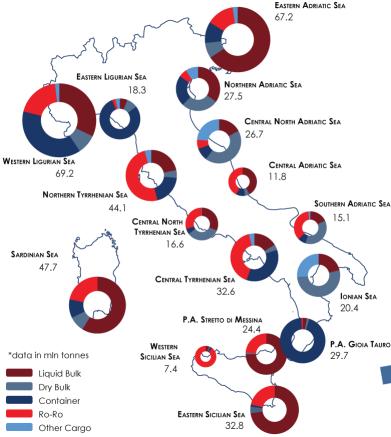


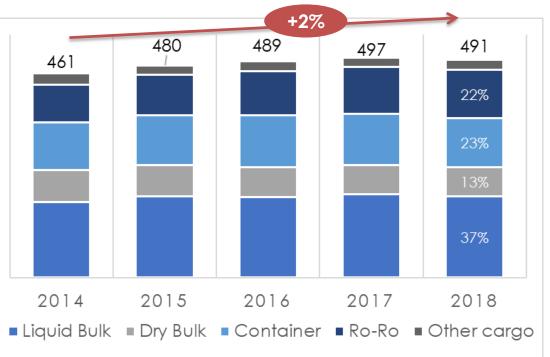
Source: SRM on Eurostat, Suez canal Authority, ISTAT, Port Authorities

Main ports & Shipping statistics in Italy



Analysis of Italian ports performance





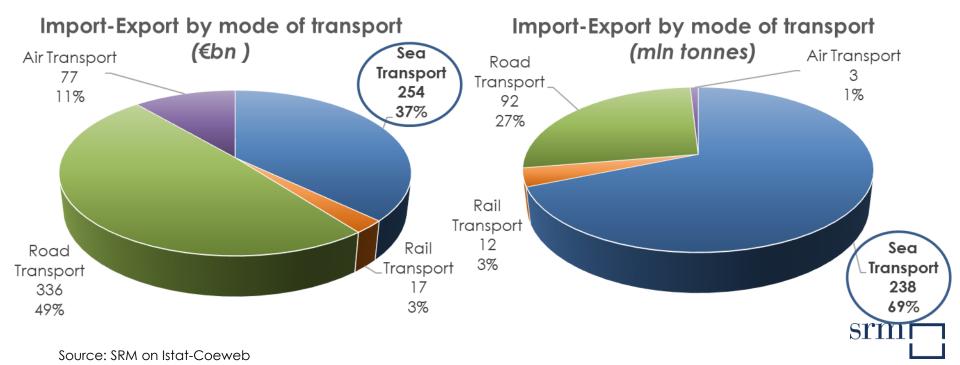
Ro-Ro with a volume of 109 mln tonnes (+3% on 2017) realized the best performance.

Srr

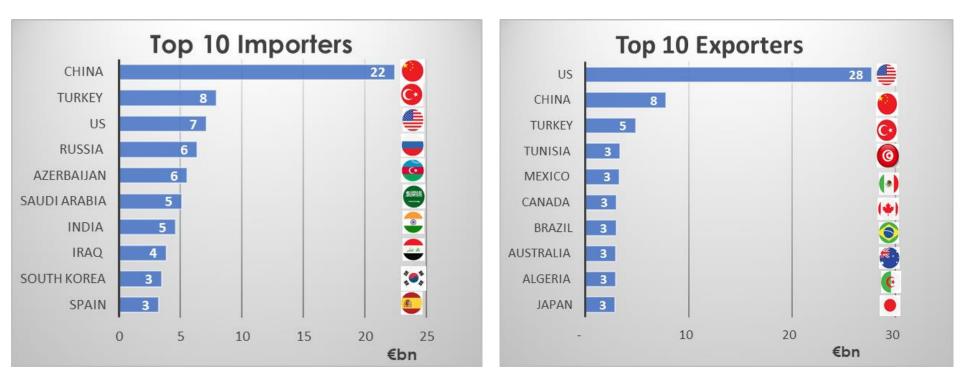
Source: SRM on Assoporti

The Italian maritime trade

- Seaborne trade in our country is worth €254 bn; over a third of Italy's import-export is carried out by ship
- In terms of quantity, trade by sea reached 69% of total traffic equal to 238 mln tonnes
- Maritime transport is clearly the most significant.



The Italian maritime trade partners



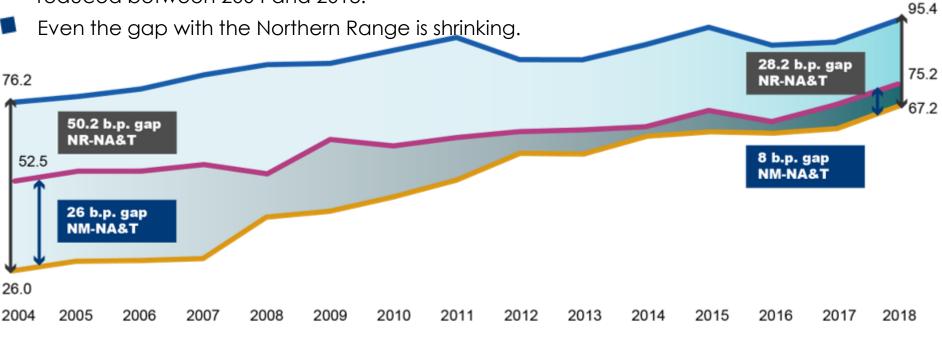


The MENA Area is increasing its competitiveness

The gap between the ports of the South and the North of the Mediterranean has greatly reduced between 2004 and 2018.

9

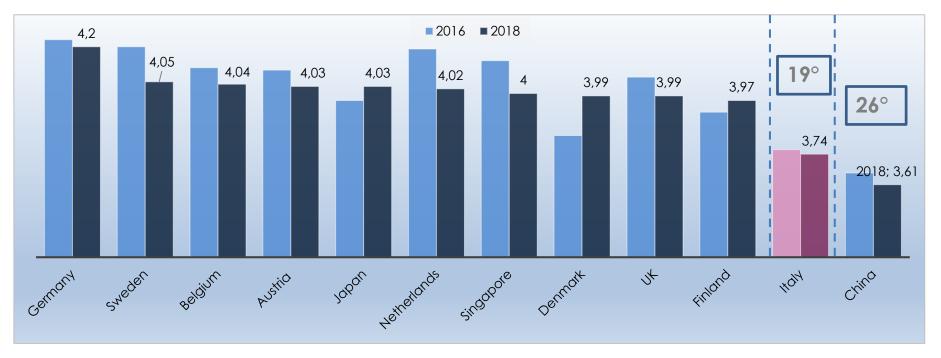
STT



Source: SRM on Unctad

Average NR	Northern Range (Germany, Netherlands, Belgium)
Average NM	North Mediterranean (Spain, France, Italy, Greece)
Average NA & T.	North Africa & Turkey (Morocco, Egypt, Turkey)

Logistic Performance Index



Source: SRM on World Bank

Italy ranks 19°; China hold the 26° place in the world



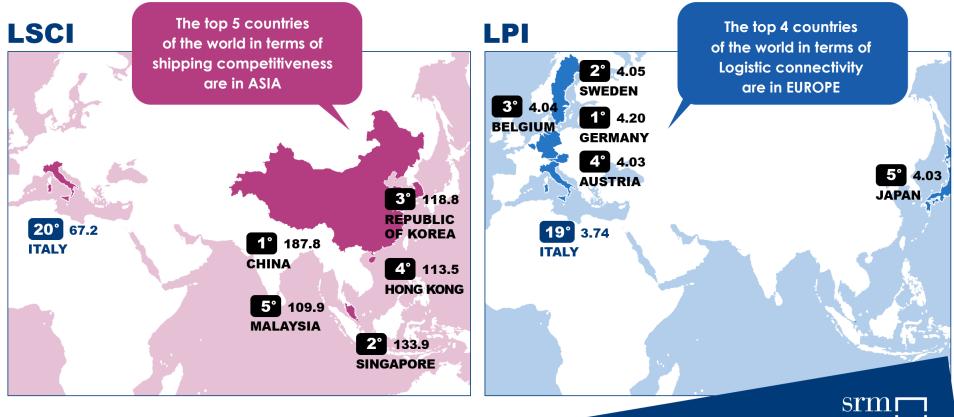
In this scenario logistic efficiency and connectivity are the new challenges in international maritime competitiveness





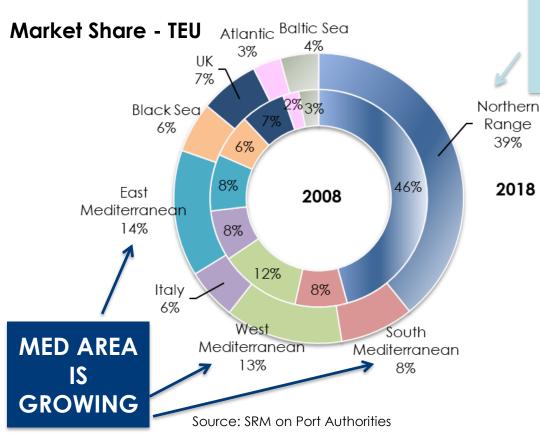
Source: SRM on Unctad

In this scenario logistic efficiency and connectivity are the new challenges in international maritime competitiveness



Source: SRM on WB and Unctad

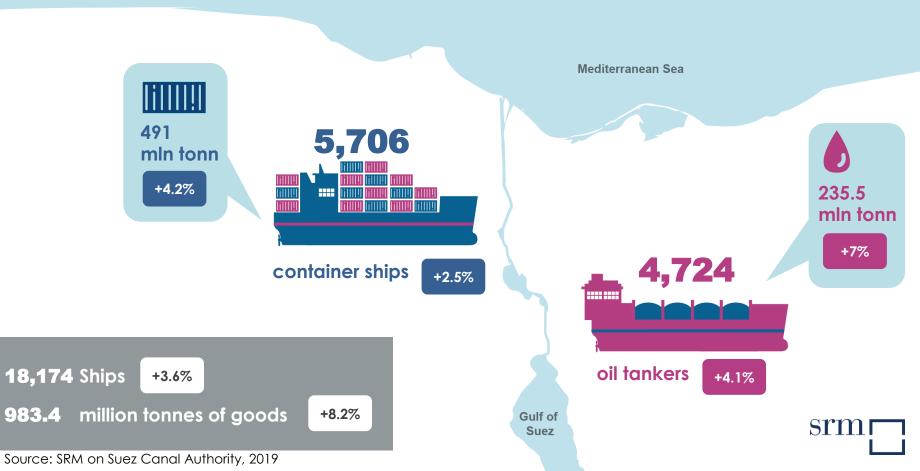
The analysis of container ports by geographic area: the new role of Med



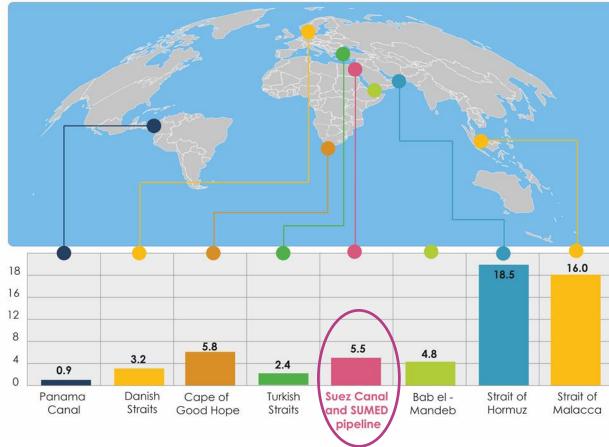
NORTHERN RANGE IS SLOWING DOWN

- Northern Range market share (39%) decreased between 2008 and 2018.
- The MED Area can be a great opportunity; between 2008 and 2018 the ports of MED Area increased their market share from 36% to 41%.

The Suez Canal: the new records



Main oil global chokepoints

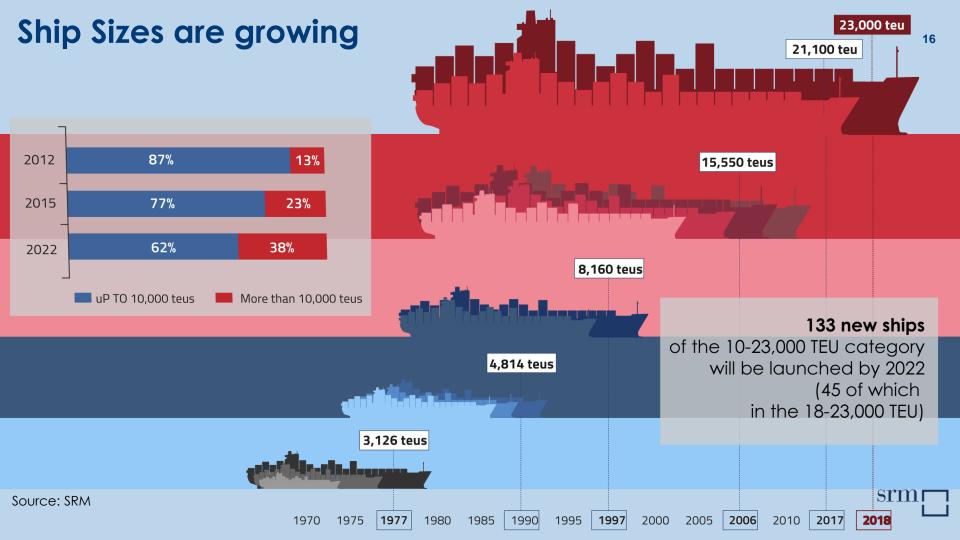


Suez (and the Sumed pipeline) was the **3rd** transit route in the world for the transport of crude oil and petroleum products with 5.5 million barrels per day.

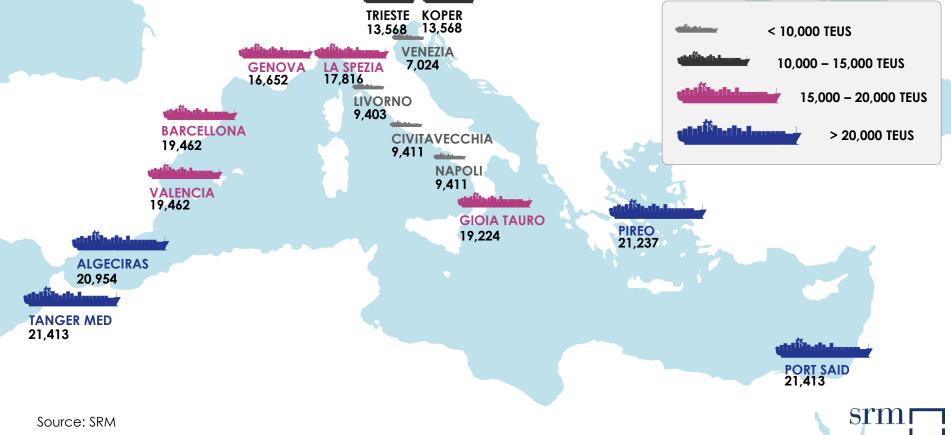
It amounts for 9% of global oil trade and LNG.

STT

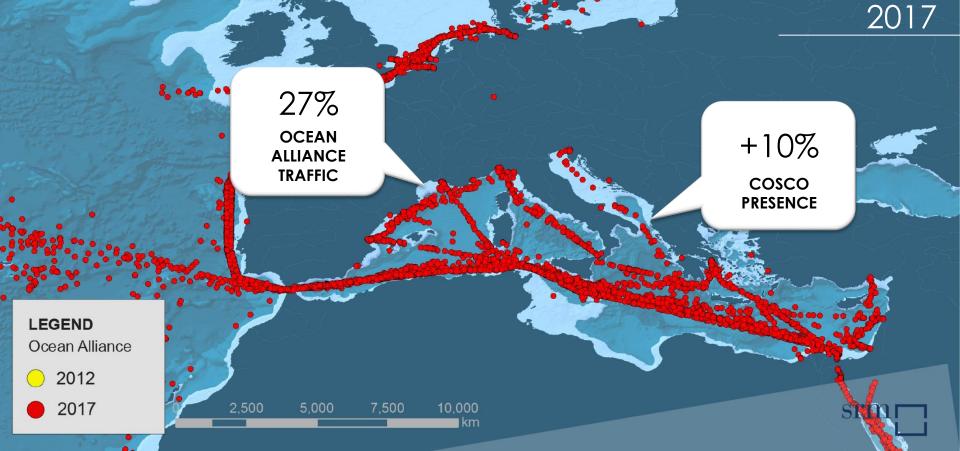
Source: SRM on U.S. Energy Information Administration



The size of the Megaships in the Mediterranean ports: Small, 17 Medium, Large or Extralarge

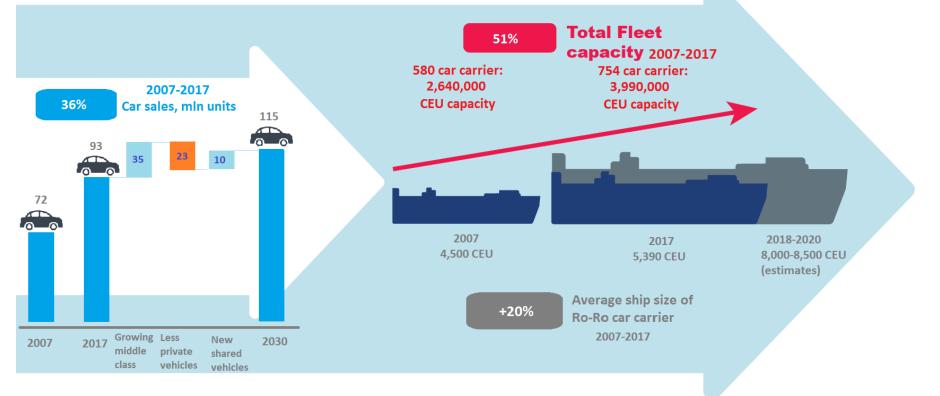


The routes of the Ocean Alliance



The Short Sea Shipping map: 41 52 Europe 46 43 70 / 542 450 84 123 60 56 50 74 261 Source: SRM on Eurostat 131 Cargo Carried 125 72 (Million tons) **< 42** 51 Main Short Sea \leftrightarrow **Shipping Corridor** 46 from to Cargo Transited 611 (Million tons)

The connection between the growth of Ro-Ro and the 20 increase of the automotive

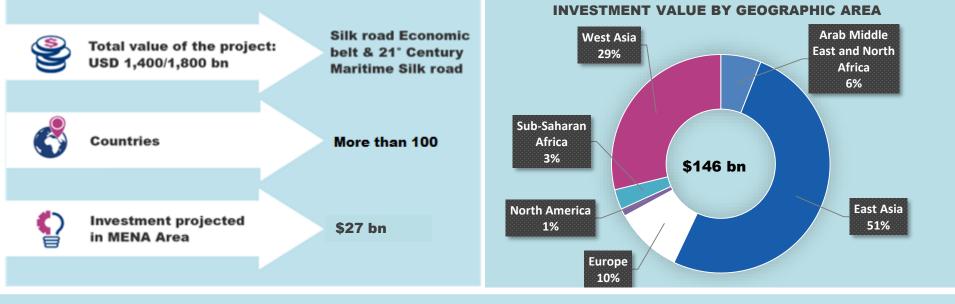


STT

- * CEU (car equivalent unit)
- * Source: SRM on WWL, BRS Group, ANFIA, Fearnleys

Ro-Ro traffic in the Mediterranean Sea Ro-Ro density map – 2012-2017 comparison Ro-Ro - 2012-2017 comparison Number of vessels < -1,500 -1.500 - -500 -500 - -50 -50 - 50 50 - 100 100 - 250 srm > 250.0000001 Kilometers

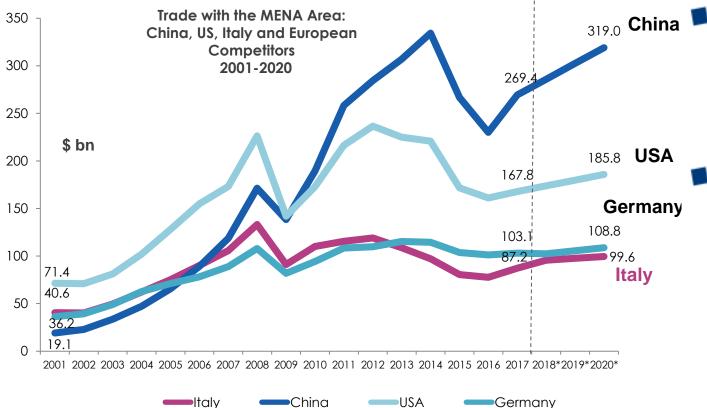
The role of BRI in the Mediterranean





22

A steady increase in trade relation towards the MENA area: 23 China is the largest partner



trade partner of **MENA** countries (\$269.4 bn import-export). Italy's trade with MENA Area: \$87 bn (+70.4% on 2001). According to SRM forecast, this trade will reach \$99.6 bn

Sri

China is the largest

in 2020.

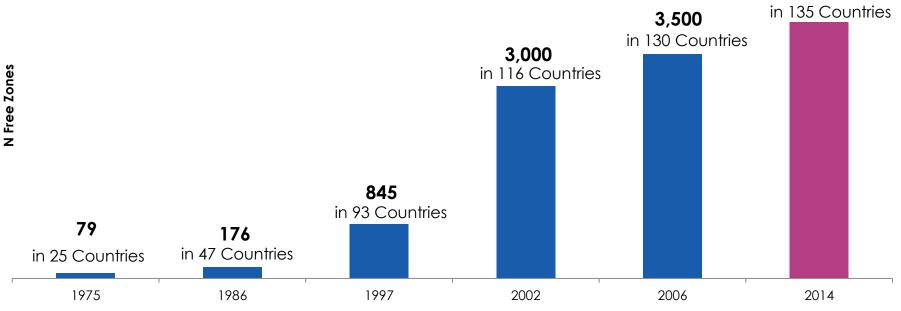
Source: SRM on UNCTAD

The Chinese chessboard



Free Zones in the World



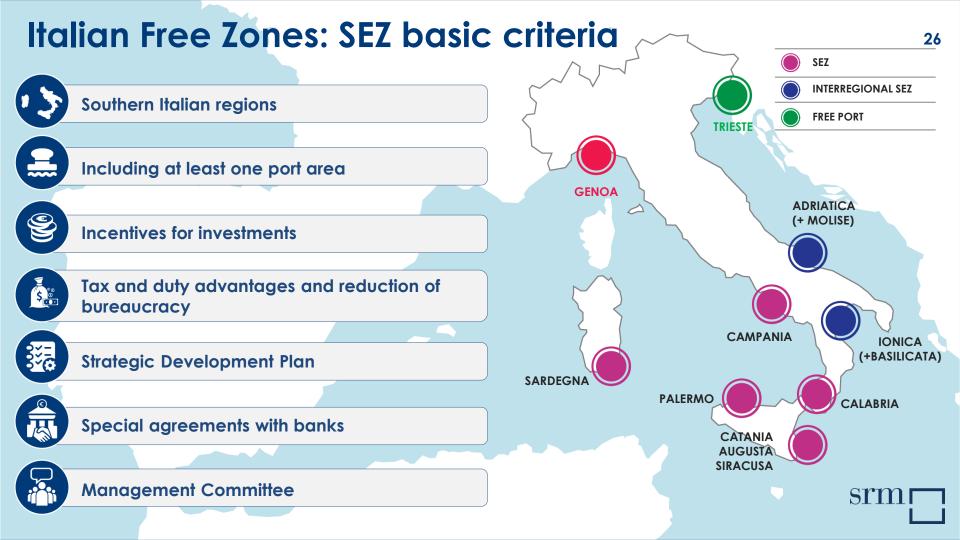


Source: SRM on Trade Performance Of Free Trade Zones, 2014 and others

- There are about 4,500 Free zones all over the world.
- These zones have created 68 million direct jobs and over \$ 500 billion of direct trade-related value added.

4,500

SI





Dedicated department for the international development of the port
Regular monitoring of routes and international trade



Dedicated department for the international development of the port
Regular monitoring of

routes and international trade



INTERMODALITY

- Dedicated department for the development of intermodal traffic
- Local transport networks
- Monitoring of local and global transport phenomena



Dedicated department for the international development of the port
Regular monitoring of

routes and international trade

₿∰

INTERMODALITY

• Dedicated department for the development of intermodal traffic

- Local transport networks
- Monitoring of local and global transport phenomena

TRAINING & ACADEMY

• Regular and consolidated relations with universities and Centres of Research

- Study rooms for students
- Heritage of publications and databases



 Dedicated department for the international development of the port
 Regular monitoring of

monitoring of routes and international trade

₿

INTERMODALITY

• Dedicated department for the development of intermodal traffic

- Local transport networks
- Monitoring of local and global transport phenomena

TRAINING & ACADEMY

- Regular and consolidated relations with universities and Centres of Research
- Study rooms for students
- Heritage of publications and databases



INNOVATION & START-UP

- The Port XL model
- Support from port managers with specialised expertise and incentives



 Dedicated department for the international development of the port
 Regular monitoring of

monitoring of routes and international trade

₿∰

INTERMODALITY

• Dedicated department for the development of intermodal traffic

- Local transport
 networks
- Monitoring of local and global transport phenomena



TRAINING & ACADEMY

• Regular and consolidated relations with universities and Centres of Research

- Study rooms for students
- Heritage of publications and databases



INNOVATION & START-UP

• The Port XL model

• Support from port managers with specialised expertise and incentives



FREE ZONE AND TERRITORIAL MARKETING

• Plan for territorial development and attraction of investments (foreign and Italian)

• Promotional plan for the Free Zones with financial and bureaucratic incentives



• Dedicated department for the international development of the port

• Regular monitoring of routes and international trade

ŧ≋⊧

INTERMODALITY

• Dedicated department for the development of intermodal traffic

- Local transport networks
- Monitoring of local and global transport phenomena

& ACADEMY

• Regular and consolidated relations with universities and Centres of Research

- Study rooms for students
- Heritage of publications and databases

Δ

INNOVATION & START-UP

• The Port XL model

• Support from port managers with specialised expertise and incentives

5



FREE ZONE AND TERRITORIAL MARKETING

• Plan for territorial development and attraction of investments (foreign and Italian)

• Promotional plan for the Free Zones with financial and bureaucratic incentives

Srm



Thank you for your attention

www.srm-maritimeconomy.com

follow us

